APPLICATION REFERENCE: PF/20/2662

LOCATION: Land East Of 42 Cley Road Holt, Norfolk

PROPOSAL: Variation of condition 1 (plans) and deletion of condition 2 of reserved matters planning permission PM/15/0804 to vary house types/external finishes, with corresponding changes to layout and landscaping, as part of planning permission PF/15/0774



north-norfolk.gov.uk

SITE LOCATION - GENERAL

Woodfield Road Access = site location **Cley Road Access** Footpath link Lane End



Key

SITE LAYOUT PROPOSED









LAYOUT EXTANT PERMISSION









COMPARATIVE APPROVED / EXTANT LAYOUTS









AFFORDABLE HOUSING





EXAMPLES OF PROPOSED HOUSE TYPES



PLOT SA REA (AR) (H)

PRONT ELEVATION

Plots 26-30



Plots 2, 4, 5, 14, 15 & 67



Plots 3,6,9,10 & 64



Plots 44 -53 (apartments)

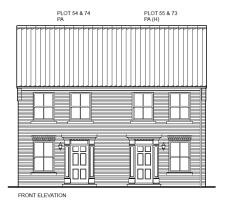
Plots 7,8,11,13,25,63, 66 & 68



16,62 & 80



EXAMPLES OF PROPOSED HOUSE TYPES



Plots 54,55 & 73,74



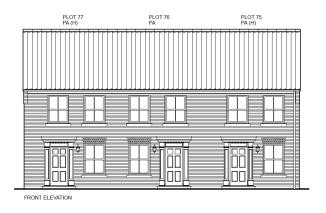
Plots 78 & 79



Plots 65 72 & 83



Plots 81 & 82



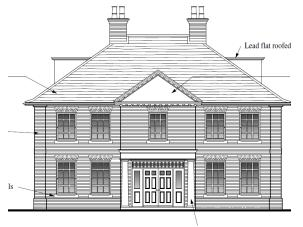
Plots 75 - 77



Plots 58 & 59

EXAMPLES OF EXTANT HOUSE TYPES







Plots 26 -29

Plots 1, 3, 13 & 15

Plots 4, 5 & 11







Plots 58,59,79 & 80

Plots 60,63,65.67 & 69





Cley Road Access





Woodfield Road Access





View to Lane End





Footpath Link from Peacock
Lane to
Woodfield Road



MAIN ISSUES

- Principle of development
- Appearance, Layout, Scale
- Impact upon designated heritage assets
- Landscaping, biodiversity and On-site Public Open Space
- Provision of Affordable Housing
- Flood risk and surface water drainage
- Residential Amenity
- Highways



RECOMMENDATION

Approve subject to :

- S106 Affordable homes
 - Conditions including:
 - Time limit for commencement , Approved plans
 - Open space management, Landscaping, Arboriculture
 - Materials, Boundary treatment
 - Highways matters
 - Construction Traffic Management Plan
 - Surface water drainage scheme
 - Finished floor levels

Final wording of conditions delegated to the Assistant Director of Planning

